Pursuant to due call and notice thereof, a regular meeting of the North Mankato City Council was held in the Municipal Building Council Chambers on November 5, 2018. Mayor Dehen called the meeting to order at 7:00 p.m. asking that everyone join in the Pledge of Allegiance. The following were present for roll call: Mayor Dehen, Council Members Whitlock, Steiner, and Norland, City Administrator Harrenstein, Finance Director McCann, Attorney Kennedy, Community Development Director Fischer, Public Works Director Host, and City Clerk Van Genderen. Absent: Council Member Freyberg.

Approval of Agenda

Council Member Steiner moved, seconded by Council Member Norland, to approve the agenda as presented. Vote on the motion: Whitlock, Steiner, Norland, and Dehen aye; no nays. Motion carried.

Approval of Council Meeting Minutes

Council Member Norland moved, seconded by Council Member Steiner, to approve the minutes of the Council meeting of October 15, 2018. Vote on the motion: Whitlock, Steiner, Norland, and Dehen aye; no nays. Motion carried.

Consent Agenda

Council Member Norland moved, seconded by Council Member Whitlock, to approve the Consent Agenda.

- A. Bills and Appropriations.
- B. Res. No. 83-18 Approving Donations/Contributions/Grants.
- C. Res. No. 84-18 Consent Assessment Agreement-507 Cornelia Street.
- D. Approved the Memorandum of Understanding with the Anthony Ford Fund.
- E. Res. No. 85-18 Approving the Assignment of the Charter Cable Franchise.

Vote on the motion: Whitlock, Steiner, Norland, and Dehen aye; no nays. Motion carried.

Public Comments Concerning Business Items on the Agenda

<u>Lucy Lowry, 2263 North Ridge Drive,</u> appeared before Council and requested clarification on the next steps for the Commerce Drive Improvement Project as there was a discussion about public engagement and hearings. Mayor Dehen commented that the agenda item has the preliminary engineering report and the project will be taken out for public comment.

Business Items

Res. No. 86-18 Receiving Feasibility Report and Calling Hearing for Project No. 18-05 DEF Commerce Drive Improvement Project.

City Engineer Dan Sarff appeared before Council and reviewed the proposed project. The plan is included in the City's Capital Improvement Plan for 2019 and significant State and Federal funds have been secured for the project. The project is on Commerce Drive from just east of Lookout Drive to just west of Lor Ray Drive. The improvements include removal and installation of bituminous pavement with aggregate base & edge drain, isolated replacement of curb and gutter, ADA pedestrian ramp and sidewalk improvements, concrete multi-use trail construction, driveway entrance construction modifications, street light improvements and additional improvements. City Engineer Sarff noted the area is mixed use and provides access to approximately 44 businesses and is a primary access point for Taylor Corp businesses. The traffic vpd is 11,500 between Lor Ray Drive and Roe

Crest Drive and 4,400 vpd between Roe Crest Drive and Lookout Drive. Between 2011 and 2015 there were a total of 15 crashes. City Engineer Sarff reviewed the street and surface structure of Commerce Drive and noted that the City utilities that were installed in the 1970s are in good condition. Commerce Drive has 73 access points and with the high traffic volumes and numerous access points safety and mobility is degraded. Discussions with Commerce Drive businesses during the Commerce Drive Development Plan have included reducing the number of access points to businesses if they have multiple accesses. Reactions to these discussions varied widely with some interested or willing to discuss reducing accesses and other businesses rejecting the idea. City Engineer Sarff indicated the City could work with those interested or they could consider a process of condemnation if the Council wanted to close certain accesses. Attorney Kennedy reported businesses could respond with a process of inverse condemnation. Council Member Steiner stated he opposed forcing access closures. City administrator Harrenstein noted this maybe a topic for longer discussion. City Engineer Sarff reviewed the proposed improvements including reconstruction of approximately 400' east of Commerce Lane to Lor Ray and a bituminous overlay on the portion from Lookout Drive east of Commerce Lane to Lor Ray Drive. He indicated there were also proposed lighting and streetscaping improvements which include wider sidewalks and a multi-use trail, enhanced lighting, street trees, branding and wayfinding, gateway enhancements, pedestrian nodes and the inclusion of art. City Engineer Sarff reviewed the estimated cost of the project which totaled \$2,796,000, with federal funding of \$1,159,414, state funding of \$700,000 and City funding of \$936,586. City Engineer Sarff indicated it was anticipated that a portion of the cost would be assessed. City staff was working on a preliminary assessment roll. Council Member Norland noted she approved of the trail and sidewalk which would improve walkability of the corridor. Mayor Dehen requested information on a mid-block crossing between Roe Crest Drive and Lor Ray Drive. City Engineer Sarff reported an access point would need to be closed and the affected business was not interested in closing the access. City Administrator Harrenstein indicated this discussion should maybe be explored and citizen input collected. City Administrator Harrenstein thanked City Engineer Sarff for his work on obtaining the funding for the project. He indicated this is a great project that will improve a busy street. Mayor Dehen requested staff continue to pursue a pedestrian crossing on the east end and continue discussion with Kwik Trip. City Attorney Kennedy indicated that since a portion of the project will be assessed the City needs to be aware of assessing the added value not necessarily a specific cost.

Open Forum

<u>Tom Hagen, 927 Lake Street</u>, appeared before Council and read a portion of a Wall Street Journal article encouraging useful public engagement.

<u>Phil Henry, 1300 Noretta Drive</u>, appeared before Council and reported scammers have been calling his phone. He also indicated he had seen deer between Lee Boulevard and Lor Ray Drive.

City Administrator and Staff Comments

Public Works Director Host stated leaf pick-up would continue and ravine inspections will begin the week of November 5, 2018.

Finance Director McCann reported a budget work session would be held on November 19, 2018, at 6:00 p.m.

City Clerk Van Genderen encouraged voters to get out and vote on November 6, 2018 and thanked election judges for their work.

Mayor and Council Comments

Council Member Norland reported she attended a workshop on racial equity and how we should live it out. She also reported attending Blue Zone meetings and indicated the City was making strides toward promoting health.

Council Member Steiner reported at the last HRA Meeting the board was able to view the updates completed to the building. He indicated everything looks good and the updates were needed.

Mayor Dehen reported that on December 4th the first Time to Talk session hosted by the YWCA would be held. He reported the Blue Zones initiative was moving forward and if the community decided to pursue a Blue Zone designation, there would be a lot of volunteer opportunities, along with full-time staffing of the initiative.

There being no further business, on a motion by Council Member Norland, seconded by Council Member Steiner, the meeting adjourned at 7:45 p.m.

	Mayor	
City Clerk		

NOTICE OF PUBLIC HEARING PROJECT NO. 18-05 DEF COMMERCE DRIVE IMPROVEMENT PROJECT

Notice is hereby given that the City Council of North Mankato will meet in the Council Chambers of the City Hall at 7:00 p.m. on November 19, 2018, to consider the making of Improvement No. 18-05DEF, an improvement on Commerce Drive from Lookout Drive to Lor Ray Drive, pursuant to Minn. Stat. §429.011 to 429.111. The estimated cost of the improvement is \$2,796,000. A reasonable estimate of the impact of the assessment will be available at the hearing. Such persons as desire to be heard with reference to the proposed improvement will be heard at this meeting.

/s/April Van Genderen City Clerk

Published in the Free Press on November 7, and November 14, 2018.



Project Location/Background

CITY OF

- Project included in City's Capital Improvement Plan for 2019
- · Significant state and federal funds secured for the project
- Project Location: Commerce Drive from just east of Lookout Drive to just west of Lor Ray Drive
- Improvements proposed:
 - o Removal and installation of bituminous pavement with aggregate base & edge drain.
 - o Isolated replacement of curb & gutter.
 - ADA pedestrian ramp and sidewalk improvements.
 - o Concrete multi-use trail construction.
 - o Driveway entrance construction/modifications.
 - Street light improvements
 - Miscellaneous streetscaping improvements



Existing Conditions

CITY OF

- Land Use:
 - o Variety of land use: retail, commercial, manufacturing, professional, church
 - Provides direct access to approximately 44 businesses
 - Primary access points for Taylor Corp businesses
- Traffic Operations
 - 11,500 vpd between Lor Ray Drive and Roe Crest Drive
 - 4,400 vpd between Roe Crest Drive and Lookout Drive
 - Three lane configuration
 - 15 total crashes on Commerce Drive between 2011 and 2015
 - Most property damage only
 - No serious injury or death
 - o No pedestrian or bicycle related crashes on the corridor

Existing Conditions (continued)

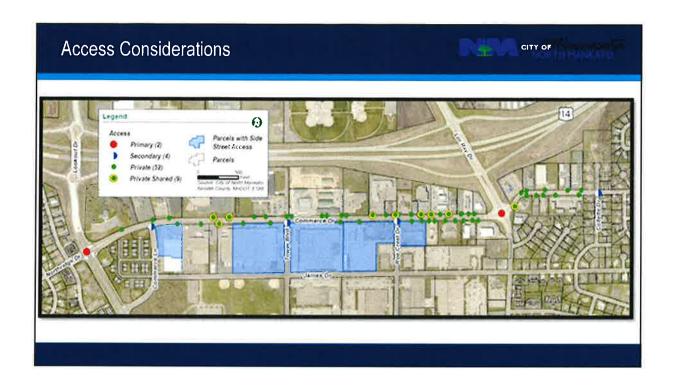
CITY OF

- Street and Surface from approx. 400' east of Commerce Lane to Lor Ray Drive:
 - Originally constructed in 1977
 - 52-feet wide with 3-lane configuration
 - Existing pavement "full-depth" bituminous pavement poor condition
 - 4' wide concrete sidewalk on the south side of the street
 - o 6' wide concrete sidewalk on the north side between Roe Crest Drive and Lor Ray Drive
 - No existing sidewalk on the north side west of Roe Crest Drive
- Street and Surface from Lookout Drive to approx. 400' east of Commerce Lane
 - Reconstructed and realigned in 1998 to align with Northridge Drive
 - 52-feet wide with 3-lane configuration
 - o Existing pavement 7" bituminous and 21"aggregate base structurally in good condition
 - o 8' wide concrete sidewalk on the south side of the street
- City Utilities:
 - Existing sanitary sewer, watermain and storm sewer installed in the 1970's
 - According to public works and utilities staff utilities are in good condition

Access Considerations



- 73 access points on Commerce Drive
- High traffic volumes & numerous access points degrade safety and mobility
- · Many businesses have multiple accesses:
 - o Conflicting left-turn movements
 - Driver confusion
 - Congestion
- Feedback during Commerce Drive ADP preparation
 - Number of access points is excessive
 - May deter patrons from visiting area retail.



Access Considerations (continued)

CITY OF

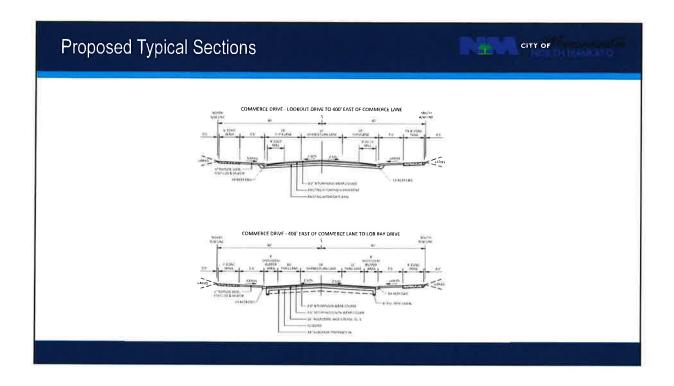
- Discussions w/ property owners during preparation of Commerce Drive ADP:
 - o Property owners having multiple accesses
 - Goal encourage closing one driveway when multiple accesses available
 - None of the proposed access closures or consolidations would have eliminated direct access to the business from Commerce Drive
- Reactions to these discussions varied considerably:
 - Several were were open to considering access modifications
 - Others were adamantly opposed to any changes
- Modification of business accesses without the consent of property owner:
 - Compensation to the property owner likely be required
 - Time consuming process
- Proposed action based on direction from City Council:
 - Continue to pursue voluntary access consolidations at critical locations
 - Consider further access consolidations be considered in the future when redevelopment occurs

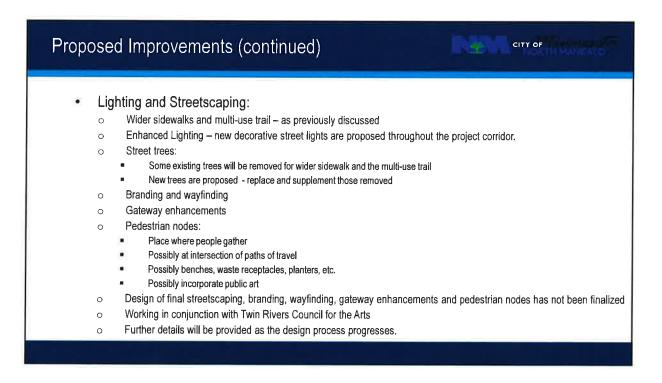
Proposed Improvements

CITY OF

- Street and Surface:
 - o From approx. 400' east of Commerce Lane to Lor Ray Drive:
 - Reconstruct the pavement section 7 inches of bituminous surfacing, 18 inches of Class 6 aggregate base, geogrid, and edge drains, all placed on a prepared subgrade
 - Isolated replacement of existing curb & gutter
 - From Lookout Drive to 400' east of Commerce Lane to Lor Ray Drive:
 - Pavement is structurally in good condition
 - Edge mill and overlay 2" bituminous surfacing
 - o 8' wide concrete multi-use trail and pedestrian ramps on the south side
 - 6' wide sidewalk tentatively proposed on the north side
 - o Re-striped to provide one drive lane in each direction and a continuous left turn lane
 - Restored boulevards and disturbed areas with topsoil and seed
- · Storm sewer:
 - Storm sewer improvements will be required to address street and intersection flooding in several areas
- City Utilities:
 - Existing utilities are in good condition no improvements proposed at this time







Construction Staging and Detour

CITY OF

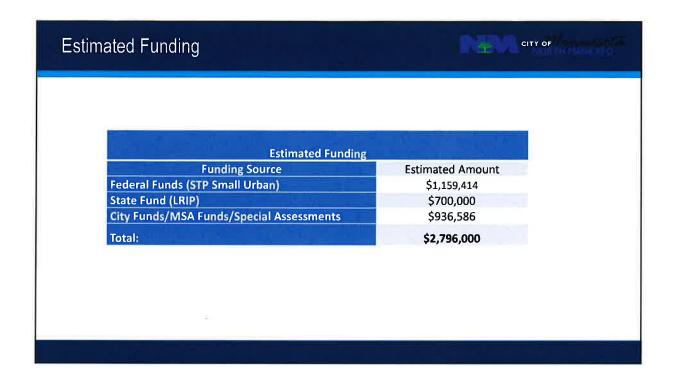
- Detailed construction staging and traffic control/detour plan will be developed during the final design
- Goal maintain access to existing businesses to the extent possible
- Construction staging to minimize interruptions to access and impacts to businesses
- Detour:
 - Through traffic will be routed around the project corridor
 - Portions of the detour will likely remain in place throughout the duration of the street/pavement construction (estimated to be approximately 6 to 8 weeks)
 - Traffic may be restored to segments of the roadway utilizing Tower Boulevard and Roe Crest Drive as the pavement reconstruction is completed
- The sidewalk, trail and street lighting construction may be completed under traffic to minimize the interruption of access to businesses.

Estimated Project Costs

CITY OF

Estimated Project Costs			
Item Estimated Cost			
Street Reconstruction	\$1,880,000		
Street Mill & Overlay	\$69,000		
Concrete Sidewalk	\$199,000		
Concrete Trail	\$215,000		
Street Lighting	\$371,000		
Streetscaping Elements	\$62,000		
Total:	\$2,796,000		

 Estimated costs include allowances for contingencies, administrative, engineering and financing costs



Special assessments will be utilized to fund a portion of the project costs City's assessment policy: 40% the of the proposed street and surface reconstruction, sidewalk, trail and lighting costs assessed to benefitting properties Special assessments to be calculated on a front footage basis Assessment rate per policy results in excessively high assessments (\$158/lin. ft.) Policy includes provisions for making adjustments/capping calculated assessments

Possible Assessment Rate Reduction

CITY OF

- Pro-rate assessment cap from previous projects:
 - Include only street reconstruction portion (no sanitary sewer and watermain)
 - o Convert per lot cap to reduced linear foot assessment rate
 - o Proposed reduced assessment rate = approx. \$67/lin. ft. (approx. 42% of calculated rate)
- Typical assessments under this scenario for assessment rate adjustment:

		Assessment with
Assessable	Assessment per Policy	Reduced Assessment
Footage	(\$158/lin. ft.)	Rate (\$67/lin. ft.)
72'	\$11,376	\$4,824
150'	\$23,700	\$10,050
3001	\$47,400	\$20,100
660'	\$104,280	\$44,220

- Maintains equitability with previous assessment projects (e.g. Roe Crest Drive, Jefferson Avenue)
- Complies with statutory requirement that assessment amount > 20% of G.O. bond amount
- City staff has met with several property owners to review possible assessments

Proposed Schedule CITY OF Task Date Resolution Receiving Report and Calling for Hearing on November 5, 2018 Improvements November 19, 2018 Improvement Hearing Resolution Ordering Improvement and Preparation of November 19, 2018 Plan and Specifications Resolution Approving Plans and Specifications and March 4, 2019 Ordering Advertisement for Bids March 26, 2019 Open Bids Resolution Declaring Cost to be Assessed and Ordering April 1, 2019 Preparation of Proposed Assessment April 1, 2019 Resolution for Hearing on Proposed Assessment May 6, 2019 **Assessment Hearing** May 6, 2019 **Resolution Adopting Assessment** May 6, 2019 **Resolution Awarding Contract** June 10, 2019 Begin Construction (Approx.) August 30, 2019 End Construction (Approx.)

Claims List - Regular



City of North Mankato, MN

By Vendor Name

Date Range: 11-19-18

Vendor Number Bank Code: APBNK-AI	Vendor Name	Payment Date	Payment Type	Discount Amount	Payment Amount	Number
00029	AG SPRAY EQUIPMENT	11/19/2018	Regular	0	26.03	90143
00078	ANDERSON, DOROTHY	11/19/2018	Regular	0	75.00	90144
02754	ASCAP	11/19/2018	Regular	o	354.13	90145
02883	BAUER, KATHLEEN	11/19/2018	Regular	0	75.00	90146
00177	BORUFF, CAROL	11/19/2018	Regular	0	80.00	90147
00189	BRAUN INTERTEC CORPORATION	11/19/2018	Regular	0	3,947.50	90148
02414	BULLERT, DAVID	11/19/2018	Regular	0	75.00	90149
02876	CARLSON, ROBERT	11/19/2018	Regular	0	80.00	90150
00226	CARPET CARE	11/19/2018	Regular	0	2,400.00	90151
02757	CINTAS	11/19/2018	Regular	0	180.80	90152
00300	COUNTRYSIDE TREE SERVICE	11/19/2018	Regular	0	6,050.00	90153
00303	CRAWLER WELDING, INC.	11/19/2018	Regular	0	716.63	90154
00313	CURB APPEAL OF SOUTHERN MINNESOTA, INC	· · · · · · · · · · · · · · · · · · ·	Regular	0	4,175.00	90155
02881	DATE, JUDITH	11/19/2018	Regular	0	80.00	90156
00331	DE MARS CONSTRUCTION	11/19/2018	Regular	0	56,566.23	90157
00344	DIAMOND VOGEL PAINT CENTER	11/19/2018	Regular	0	18.80	90158
00379	EILDERS, MARCELLA	11/19/2018	Regular	0	80.00	90159
00387	EMERGENCY AUTOMOTIVE TECHNOLOGY, INC		Regular	0	292.74	90160
02489	ERNST, LYNDA	11/19/2018	Regular	0	80.00	90161
00399	ETZELL, KAREN	11/19/2018	Regular	0	80.00	90162
00401	EXPRESS SERVICES, INC.	11/19/2018	Regular	0	1,080.03	90163
00432	FLEETPRIDE	11/19/2018	Regular	0	255.60	90164
02407	GEISTFELD, ERNEST	11/19/2018	Regular	0	80.00	90165
02939	GELDNER UNDERGROUND, INC.	11/19/2018	Regular	0	845.50	90166
02891	GLOBAL SPECIALTY CONTRACTORS, INC.	11/19/2018	Regular	0	520,233.00	90167
00524	HALSTEAD, WILLIAM	11/19/2018	Regular	0	170.50	90168
02879	HANSON, MAE	11/19/2018	Regular	0	152.50	90169
02940	HARDLINE EQUIPMENT	11/19/2018	Regular	0	2,458.73	90170
02880	HILLESHEIM, STACY	11/19/2018	Regular	0	72.50	90171
00563	HINIKER HOMES, INC.	11/06/2018	Regular	0	12,257.85	90135
00566	HIRVELA, JAMES	11/19/2018	Regular	0	75.00	90172
02415	HOHERTZ, SHARON	11/19/2018	Regular	0	72.50	90173
00579	HOOEY, PATRICIA	11/19/2018	Regular	0	75.00	90174
00590	HUDSON, DAVID	11/19/2018	Regular	0	176.00	90175
02154	I STATE TRUCK CENTER	11/19/2018	Regular	0	115,008.46	90176
02429	J D TRUFFLES CATERING	11/19/2018	Regular	0	335.00	90177
02917	JENNINGS, STROUSS & SALMON, P.L.C.	11/19/2018	Regular	0	3,800.00	90178
00639	JOHN DEERE FINANCIAL	11/19/2018	Regular	0	121.05	90179
02675	JOHNSON AGGREGATES	11/19/2018	Regular	0	242.90	90180
02421	JOHNSON, CHARLES	11/19/2018	Regular	0	77.50	90181
00644	JOHNSON, JEAN	11/19/2018	Regular	0	72.50	90182
02411	JUDKINS, WES	11/19/2018	Regular	0	155.00	90183
00676	KEELEY FARM DRAINAGE/LANDSCAPE SUPPLIE		Regular	0	58.00	90184
00686	KEMP, JANIS	11/19/2018	Regular	0	80.00	90185
02406	KENDALL, KAY	11/19/2018	Regular	0	157.50	90186
00690	KENNEDY & GRAVEN CHARTERED	11/19/2018	Regular	0	131.25	90187
00692	KEY CITY AUTO PARTS, INC.	11/19/2018	Regular	0	35.00	90188
00697	KIRSCHBAUM, JAMES	11/19/2018	Regular	0	75.00	90189
00698	KLASEUS, LORRAINE	11/19/2018	Regular	0	80.00	90190
00704	KLUTE, SUSAN	11/19/2018	Regular	0	148.50	90191
02928	LAROCHELLE, DAVID	11/19/2018	Regular	0	100.00	90191
02882	LINDFORS, PAUL	11/19/2018	Regular	0	120.00	90192
00785	LOVIK, CAROLYN	11/19/2018	Regular	0	80.00	90193
00797	MAC TOOLS DISTRIBUTOR	11/19/2018	Regular	0	169.99	90194
02873	MACCABEE, MICHELANGELO	11/19/2018	Regular	0	80.00	90195
02884	MACCABEE, RACHEL	11/19/2018	Regular	0	75.00	
00800	MADDEN, GALANTER, HANSEN, LLP	11/19/2018	Regular	0		90197 90198
	MADDEN, OALANTEN, HANDLIN, ELF	11/13/2010	repara	, U	2,113.3/	20120

00812	MANKATO BEARING COMPANY	11/19/2018	Regular	0	128.29	90199
00829	MANKATO PUBLIC SCHOOLS	11/19/2018	Regular	О	75.00	
00847 00875	MATHESON TRI-GAS, INC.	11/19/2018	Regular	0	134.91	
00873	METRO SALES, INC. MEYER, ROBERT	11/19/2018 11/19/2018	Regular Regular	0	120.00	90202
02413	MEYERS, DIANE	11/19/2018	Regular	0	80.00 80.00	90203 90204
00884	MIDDLETON, JAMES E	11/19/2018	Regular	0	75.00	90205
00885	MIDLER, MARK	11/19/2018	Regular	0	77.50	90206
02532	MIKE'S LLC	11/08/2018	Regular	0	4,971.42	
02055	MINNESOTA/WISCONSIN PLAYGROUND	11/09/2018	Regular	0	55,732.68	90141
02486	MORK, KATHY	11/19/2018	Regular	0	75.00	90207
00979	MORK, STEVE	11/19/2018	Regular	0	170.50	90208
00985 01021	MOSS & BARNETT	11/19/2018	Regular	0	975.00	90209
01021	NEIR, HELEN NERE, MARY	11/19/2018 11/19/2018	Regular	0	95.00	90210
01037	NICOLLET COUNTY	11/19/2018	Regular Regular	0	75.00 572.46	90211 90142
02060	NORTHERN COMFORT	11/19/2018	Regular	Ö	157.70	90212
01076	OLD DOMINION BRUSH	11/19/2018	Regular	o	189.25	90213
02420	OLIVER, DANIEL	11/19/2018	Regular	o	152.50	90214
01106	PETTY CASH	11/19/2018	Regular	0	171.45	90215
01133	POWERPLAN/RDO EQUIPMENT	11/19/2018	Regular	0	1,245.84	90216
02410	PRATT, TERESA	11/19/2018	Regular	0	72.50	90217
02801	REHNELT EXCAVATING LLC	11/06/2018	Regular	0	476.67	90136
01191 02485	RELIANCE ELECTRIC OF SOUTHERN MINNESOT		Regular	0	285.56	90218
01247	SANDVIG, GARY SCHILLING, ELAINE	11/19/2018 11/19/2018	Regular Regular	0	80.00	90219 90220
01251	SCHMIDT, MELANIE	11/19/2018	Regular	0	170.50 80.00	90220
01252	SCHMIDT, RONALD	11/19/2018	Regular	o	80.00	90222
01259	SCHULTZ, CAROL	11/19/2018	Regular	0	72.50	
01261	SCHULTZ, ROY	11/19/2018	Regular	0	75.00	90224
02416	SENDEN, THOMAS	11/19/2018	Regular	0	176.00	90225
02418	SIMONSON, EUNICE	11/19/2018	Regular	0	80.00	90226
02427	SMITH, JAMES	11/19/2018	Regular	0	72.50	90227
01297	SOUTH CENTRAL COLLEGE	11/19/2018	Regular	0	315.00	90228
01358 01402	SULLIVAN, PATRICIA TIRE ASSOCIATES	11/19/2018 11/19/2018	Regular	0	75.00	90229
01428	TUNGSVIK, BYRON	11/19/2018	Regular Regular	0	492.09 75.00	90230 90231
02150	U.S. BANK	11/19/2018	Regular	0	590,000.00	90232
01436	ULMEN, ANTHONY	11/19/2018	Regular	0	176.00	90233
01441	UNITED RENTALS, INC.	11/19/2018	Regular	0	240.00	90234
02640	VALLEY LANDSCAPE SUPPLY	11/19/2018	Regular	0	29.00	90235
02423	VANBUSKIRK, KAY	11/19/2018	Regular	0	75.00	90236
02875	WAHOSKE, MARCIA	11/19/2018	Regular	0	80.00	90237
01525 01527	WEST CENTRAL SANITATION, INC.	11/19/2018	Regular	0	38,273.25	90238
01527	WESTPHAL, MARGARET WIEDERICH, WANDA	11/19/2018 11/19/2018	Regular Regular	0	155.00	90239
02412	WILCOX, THOMAS	11/19/2018	Regular	0	77.50 80.00	90240 90241
01538	WILSON, ROSE	11/19/2018	Regular	0	72.50	90242
02877	WRIGHT, MARK	11/19/2018	Regular	0	80.00	90243
01556	WYROWSKI, MARY CLARE	11/19/2018	Regular	0	152.50	90244
01564	ZELLMER, GARY	11/19/2018	Regular	0	75.00	90245
02402	ZELLMER, MARY	11/19/2018	Regular	0	80.00	90246
00101	AT&T MOBILITY	11/09/2018	Bank Draft	0	28.03	DFT0002574
00241	CHARTER COMMUNICATIONS	11/09/2018	Bank Draft	0	496.84	DFT0002587
02058 02058	CONSOLIDATED COMMUNICATIONS CONSOLIDATED COMMUNICATIONS	11/06/2018	Bank Draft	0	3,750.26	DFT0002554
02058	CONSOLIDATED COMMUNICATIONS CONSOLIDATED COMMUNICATIONS	11/09/2018 11/09/2018	Bank Draft Bank Draft	0	42.94 37.06	DFT0002581 DFT0002582
02058	CONSOLIDATED COMMUNICATIONS	11/09/2018	Bank Draft	o	41.06	DFT0002582
02058	CONSOLIDATED COMMUNICATIONS	11/09/2018	Bank Draft	o	41.40	DFT0002584
02058	CONSOLIDATED COMMUNICATIONS	11/09/2018	Bank Draft	0	338.73	DFT0002585
02058	CONSOLIDATED COMMUNICATIONS	11/09/2018	Bank Draft	0	37.06	DFT0002586
00311	CULLIGAN WATER CONDITIONING	11/06/2018	Bank Draft	0	27.00	DFT0002552
00311	CULLIGAN WATER CONDITIONING	11/06/2018	Bank Draft	0	33.75	DFT0002553
02142	HUNAN GARDEN	11/07/2018	Bank Draft	0	76.26	DFT0002571
00608 00733	INGRAM LIBRARY SERVICES LAKES GAS CO #10	11/15/2018	Bank Draft	0	614.94	DFT0002595
00749	LAWSON PRODUCTS, INC	11/14/2018 11/14/2018	Bank Draft Bank Draft	0	107.00 418.46	DFT0002591 DFT0002592
		-1, 1, 1, 2010			410.40	DI 10002392

00775	LIP WASTE & RECYCLE, LLC	11/09/2018	Bank Draft	0	340.00	DFT0002573
00857	MC GOWAN WATER CONDITIONING, INC.	11/06/2018	Bank Draft	0	25.65	DFT0002551
00923	MINNESOTA DEPARTMENT OF LABOR & INDU!		Bank Draft	0	30.00	DFT0002575
00923	MINNESOTA DEPARTMENT OF LABOR & INDU:		Bank Draft	0	20.00	DFT0002576
00923	MINNESOTA DEPARTMENT OF LABOR & INDU:	1. 1.	Bank Draft	0	10.00	DFT0002577
00923	MINNESOTA DEPARTMENT OF LABOR & INDU:		Bank Draft	0	20.00	DFT0002578
00923	MINNESOTA DEPARTMENT OF LABOR & INDU!		Bank Draft	0	10.00	DFT0002579
00923	MINNESOTA DEPARTMENT OF LABOR & INDU!	- 1. 1.	Bank Draft	0	20.00	DFT0002580
01335	STAPLES ADVANTAGE	11/06/2018	Bank Draft	0	319.80	DFT0002556
01335	STAPLES ADVANTAGE	11/07/2018	Bank Draft	0	419.06	DFT0002572
01470	VERIZON WIRELESS	11/14/2018	Bank Draft	0	30.12	DFT0002593
02178	WASTE MANAGEMENT OF WI-MN	11/06/2018	Bank Draft	0	280.74	DFT0002550
00028	AFFORDABLE TOWING OF MANKATO, INC.	11/21/2018	EFT	0	100.00	1328
00105	AUTO VALUE MANKATO	11/21/2018	EFT	0	454.79	1329
00123	BATTERIES+BULBS	11/21/2018	EFT	0	55.80	1330
00174	BOLTON & MENK, INC.	11/21/2018	EFT	0	6,405.50	1331
00176	BORDER STATES ELECTRIC SUPPLY	11/21/2018	EFT	0	29,384.23	1332
00216	C & S SUPPLY CO, INC.	11/21/2018	EFT	0	526.97	1333
02706	CORE & MAIN LP	11/21/2018	EFT	0	1,269.42	1334
00310	CRYSTEEL TRUCK EQUIPMENT, INC	11/21/2018	EFT	0	488.40	1335
00369	EBSCO INFORMATION SERVICES	11/21/2018	EFT	0	955.37	1336
00453	FREYBERG PETROLEUM SALES, INC.	11/21/2018	EFT	0	2,847.71	1337
00463	G & L AUTO SUPPLY, LLC	11/21/2018	EFT	0	1,095.90	1338
00494	GOPHER STATE ONE-CALL	11/21/2018	EFT	0	338.85	1339
02114	HYDRO KLEAN	11/21/2018	EFT	0	1,980.00	1340
01274	JADD SEPPMANN & SONS, INC.	11/21/2018	EFT	0	2,048.33	1341
00691	KENNEDY & KENNEDY LAW OFFICE	11/21/2018	EFT	0	10,553.24	1342
00743	LARKSTUR ENGINEERING & SUPPLY, INC.	11/21/2018	EFT	0	22.15	1343
00776	LLOYD LUMBER CO.	11/21/2018	EFT	0	305.15	1344
00796	MACQUEEN EQUIPMENT, INC.	11/21/2018	EFT	0	371.10	1345
00874	MENARDS-MANKATO	11/21/2018	EFT	0	864.47	1346
00910	MINNESOTA VALLEY TESTING LAB, INC.	11/21/2018	EFT	0	418.00	1347
00956	MINNESOTA WASTE PROCESSING CO.	11/21/2018	EFT	0	33,990.56	1348
00997	MTI DISTRIBUTING CO	11/21/2018	EFT	0	1,896.55	1349
01009	NAPA AUTO PARTS - MANKATO	11/21/2018	EFT	0	53.97	1350
01052	NORTH CENTRAL INTERNATIONAL	11/21/2018	EFT	0	239.00	1351
02005	PANTHEON COMPUTERS	11/21/2018	EFT	0	2,459.97	1352
01090	PARAGON PRINTING, MAILING & SPECIALTIES	11/21/2018	EFT	0	518.07	1353
01099	PET EXPO DISTRIBUTORS	11/21/2018	EFT	0	50.00	1354
02747	RENT-N-SAVE	11/21/2018	EFT	0	503.55	1355
01211	RIVER BEND BUSINESS PRODUCTS	11/21/2018	EFT	0	2,612.97	1356
01281	SIGN PRO	11/21/2018	EFT	0	10.00	1357
02175	STREAMLINE COMMUNICATIONS, LLC	11/21/2018	EFT	0	272.00	1358
01552	WW BLACKTOPPING, INC	11/21/2018	EFT	0	3,568.30	1359
01563	ZARNOTH BRUSH WORKS, INC.	11/21/2018	EFT	0	924.00	1360
02046	BLUE CROSS BLUE SHIELD OF MINNESOTA	12/03/2018	Bank Draft	0	95,592.00	DFT0002557
02181	ETS CORPORATION	11/02/2018	Bank Draft	0	1,482.74	DFT0002549
00614	INTERNAL REVENUE SERVICE	11/07/2018	Bank Draft	0	3,864.36	DFT0002564
00614	INTERNAL REVENUE SERVICE	11/07/2018	Bank Draft	0	10,621.89	DFT0002566
00614		11/07/2018	Bank Draft	0	11,144.20	DFT0002567
00892		11/07/2018	Bank Draft	0	284.21	DFT0002562
02003	<u>.</u>	11/06/2018	Bank Draft	0	8,391.00	DFT0002558
02003		11/07/2018	Bank Draft	0	5,404.23	DFT0002565
02766		11/07/2018	Bank Draft	0	99.00	DFT0002568
01477		11/06/2018	Bank Draft	0	293.69	DFT0002555
01477	<u> </u>	11/09/2018	Bank Draft	0	55.53	DFT0002588
01557	· · · · · · · · · · · · · · · · · · ·	11/14/2018	Bank Draft	0	14.41	DFT0002594
		,,	· · ·	-	1 505 670 00	D1 10002334

1,686,879.90 181

Authorization Signatures

All Council

The above manual and regular claims lists for 11-19-18 are approved by:	
MARK DEHEN- MAYOR	
DIANE NORLAND- COUNCIL MEMBER	
WILLIAM STEINER- COUNCIL MEMBER	
ROBERT FREYBERG- COUNCIL MEMBER	
JAMES WHITLOCK- COUNCIL MEMBER	



Receipt #_

Book

Online

Park

Police

Staff Initials

PARK PERMIT

1001 Belgrade Ave North Mankato, MN 56003 507-625-4141 www.northmankato.com

Permit #: <u>20</u> -2019 Date: <u>5 /18 / 19</u>	Start time: 6:00 am Fee: \$ 100.00 Stop time: 11:00 am
Shelter: Spring Lake Shelter #1	☐ Spring Lake Shelter #2 ☐ Wheeler Park Indoor Shelter
Event Name: Monroe Colo	ir Run
Name: Jackie Murray	
Address: 441 Monroe Au	Je .
Phone: 507-38a-5342	# of People: 200~300
Use of Tents (or anything requiring staking) *Bounce House requires waiver Notes:	☑ No ☐ Yes * If Yes, Please contact Gopher State One Call
Alcoholic Beverages (wine & beer only) Please specify: Cans Keg Cans	No Pes * \$300 refundable deposit and \$30 keg permit Catering* (must contact City Hall)
Audio (requires audio permit) Bullhorn	No ☐ Yes * If Yes, Please fill out Audio Permit.
 Allowed Personal grills Keg beer provided a permit is obtained Fishing/ice fishing on Ladybug Lake and Spring Lake only Pets in Benson Park, Bluff Park and Spring Lake Park pro are on a 6' leash Canoes and kayaks on Ladybug Lake and Spring Lake (ounder 12 must be accompanied by an adult and wear a life Hog roasts provided they are on a hard-surfaced lot 	 Glass containers Campfires / Bonfires / Fire Rings Children Snowmobiles, ATVs, golfing, swimming, boating and motorized
I, the undersigned, understand that the park shape the installation of additional tents or stakes and to service lines.	helter reservation fee is non-refundable. If prior approval is not obtained for d causes disruption of utility services, I agree to be held liable for any repairs
SIGNED: Applicant APPROVED DENIED	ermit Instructions and understand that failure to comply with the audio instructions pility to obtain an audio permit. 11/5/20 8 Date
□ REFER TO COUNCIL City Clerk	Date



1001 Belgrade Ave., PO Box 2055 North Mankato, MN 56003 507-625-4141 Fax: 507-625-4252 www.northmankato.com

For Office Use Only	
APP	ROVED
D	ENIED
☐ PARK USE	☐ AUDIO USE

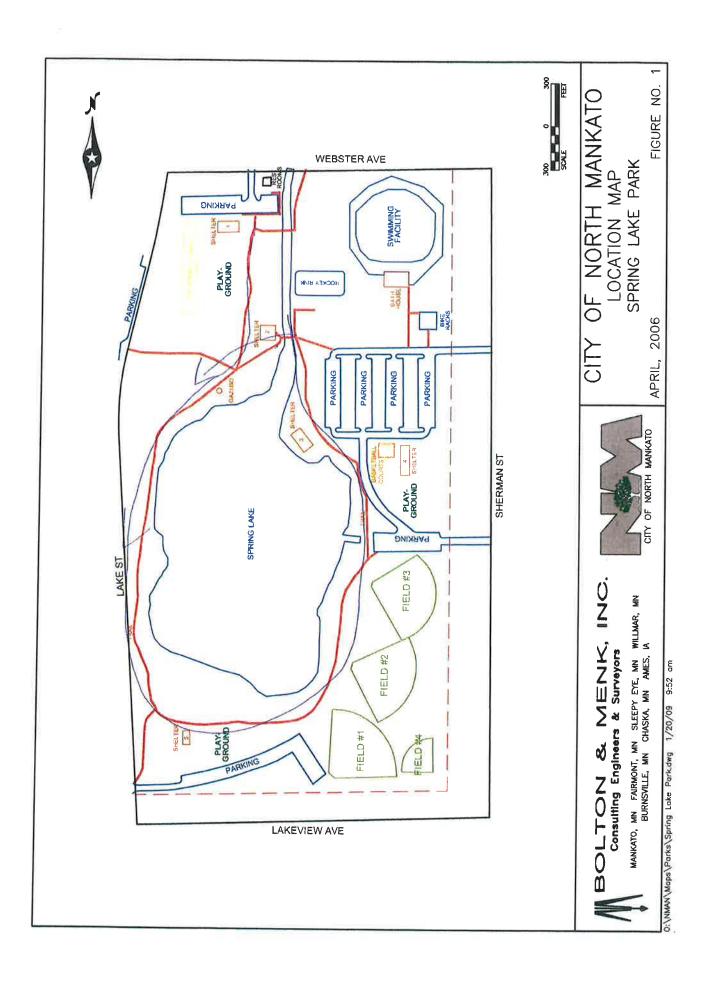
Application For PARADE PERMIT

REQUIRED INFORMATION:

- Application for Parade Permit
- Map of Parade Route
- \$35 Application Fee

Thirty (30) days inadvance of the parade date.

Name of Applicant	Address 41 Mmany.	Phone 507. 382.4	Email 5342 jackic, M. M.
Sponsoring Organization			1 9
Name	Address	Phone	* :
Morroe Pro	441 Morrix Ne	50	1.382:5342
Contact during event		Phone	12 - 2217
Murray		507.38	1.6517
Event Location Driver Lake Par	K Sheller #1	Date 5.18.19	From Time To
Occasion for Parade	wn		
Parade Description / Composition			
1 1 1 1 1 1 1 1 1 1 1 1 1 1 1 1 1 1 1	ising Went		
Estimated Number of Participants	:230		
As duly authorized representative for a permit to parade in the Cityledge, the above is an accurate a this permit and subject to the proparade participants and the order	y of North Mankato, Minnesot and true description of the para ovisions and conditions which	 a. I hereby certify the ide. I agree to execute may be necessary to 	at, to the best of my know- e the parade according to
ade Su	ach	11/5/	2018
Applicant		Date	
Pursuant to Section 70.21 of th	e North Mankato City Code I	hereby authorize a n	arade permit for the
applicant organization. This pe	rmit shall be valid only under	the conditions recom	mended by the City
of North Mankato and only for	•		onada oy und endy
to Sun	/a		
Im Dut		11/14/	18
Chief of Police		Date	
Caswell Sports Director		Date	





1001 Belgrade Ave., PO Box 2055 North Mankato, MN 56003 507-625-4141 Fax: 507-625-4252 www.northmankato.com

For Office Use Only		
APPROVED		
DENIED		
☐ PARK USE	☐ AUDIO USE	

Application For PARADE PERMIT

REQUIRED INFORMATION:

- Application for Parade Permit
- Map of Parade Route
- \$35 Application Fee

Thirty (30) days inadvance of the parade date.

Name of Applicant BobWIZ 232 Belgrade	Phone 507- AVI. 382-40	Email Whobholz
Sponsoring Organization Name Address	Phone	No
Bells on Belgrade "	507	-382-6001
Contact during event Jeni Bobholz	Phone	T)
Event Legation	Date 12-1-18	From Time To
BUIS ON BUGRO	rd e	
Parade Description / Composition		
holiday light parade		
holiday light pakade Estimated Number of Participants: 15 to 20 float	ち	Same rouse as
As duly authorized representative or agent of the parade sponsoring for a permit to parade in the City of North Mankato, Minnesota. I edge, the above is an accurate and true description of the parade, this permit and subject to the provisions and conditions which maparade participants and the orderly and safe movement of public to	hereby certify that, to I agree to execute the y be necessary to pro-	to the best of my know- ne parade according to
Jun Bobhaly	11/5/	18
Applicant	Date! !	
Pursuant to Section 70.21 of the North Mankato City Code, I her applicant organization. This permit shall be valid only under the of North Mankato and only for the date and time indicated.	eby authorize a para conditions recomme	de permit for the nded by the City
m Selle	11/8/18	
Chief of Police	Date	•
Caswell Sports Director	Date	
· · · · · · · · · · · · · · · · ·	LIMIE	



1001 Belgrade Avenue North Mankato, MN 56003 507-625-4141 Fax: 507-625-4151

www.northmankato.com

Audio Permit	2018
Park Permit	2018

Audio Permit

About:

An audio permit is required for anyone operating outdoor amplified sound (i.e., a loudspeaker, public address system, or sound amplifying equipment). All Audio Permits must be approved by the Council. The sound system cannot be operated before 7:00 am or after 10:00 pm. There is a \$25 fee.

Audio Permit Responsibilities:

- An onsite event coordinator must be available by mobile during the event.
- An applicant will provide a schedule of any music or entertainment proposed to occur during the event.
- A beginning and end time must be supplied on the application, and the event coordinator must ensure compliance.
- Applicants must comply with City Code Ordinance 90.045 and Minnesota Rules Chapter 7030 which limits noise.
- Noise levels cannot exceed 60 dBA more than 50 percent of the time.

What happens if there is a noise complaint?

- A North Mankato Patrol Officer will meet with the complainant and evaluate and measure the noise using a decibel reader at the location of the complainant.
- If the noise is found out of compliance, the Patrol Officer will contact the onsite event coordinator, and the amplified sound must be turned down.
- If the onsite event coordinator does not comply, the event will be immediately terminated, and the group will be disbursed.
- Failure to comply will affect future ability to obtain an audio permit.

AMPLIFIED SOUND:	X DJ	'E MUSIC/BAND /KARAOKE MACH THER:	line	DATE OF EVENT: MAN 11th 2019 BEGIN TIME: 10 AVY END TIME: 1230 PM
LOCATION / SHELTER:	Spring	Lake SV	netter	192
EVENT NAME: WA	IK MS	Manke	uto_	
ONSITE COORDINATOR	R: PR	INT NAME:	TBD	
	М	DBILE NUMBER:	TBD	*)
VITH THE UNDERSIGNE	D, HAVE REC	CEIVED THE AUDI	O PERMIT AN	ND UNDERSTAND THAT FAILURE TO COMPLY VENT FUTURE ABILITY TO OBTAIN AN AUDIO
PERMIT. SIGNATURE: (Aut	huz Cl	pelupo	D	DATE: 9/12/18
POLICE CHIEF: CITY CLERK:	- Dull	V		DENIED APPROVED
BOOK D POLICE	1 1000	£ 1655.00 F		
A BOOK A. I POLICE	- J ONLIN	F \$ \$25.00 F	CC	STAFF INTIALS



PARK PERMIT

1001 Belgrade Ave North Mankato, MN 56003 507-625-4141 www.northmankato.com

Permit #:	1420		Start time:	4 8 00 am	Fee:	\$ 200.00
Date:	5/11/19		Stop time.	nk · [[- [
.				pup 2:00 pm		
Shelter:	Spring Lake	Shelter #1	⊠ Spring L	ake Shelter #2	☐ Wheeler	Park Indoor Shelter
Event Name	e: MS Wa	lk				
Name: Co	ourtney 1					5.
Address:	courtne	y. cleverin	1902 (G) 19	mss org		
Phone: 5	15-267-9	068		# of Pe	ople;	
Use of Te	e nts (or anything re *Bounce House	equiring staking) e requires waiver	図 No 図	Nes * If Yes, Pleas 800-252-116	e contact Gop 6 one week pr	her State One Call ior to event.
	: Beverages (wine specify: Ca		₩ No □		ndable deposi	it and \$30 keg permit
Audio (re	quires audio perm	nit)	□ No 🗵	Yes * If Yes, Plea	ase fill out Aud	io Permil.
Allowed				Prohibited		
 Fishing/ice fishers Pets in Bensorate on a 6' le Canoes and under 12 must 	wided a permit is obtair shing on Ladybug Lake on Park, Bluff Park and	and Spring Lake only Spring Lake Park pro se and Spring Lake (on adult and wear a life	ovided they children	 Pets (allowed in Benso Glass containers Campfires / Bonfires / Snowmobiles, ATVs, of flotation devices Dunk Tanks Audio equipment may 	mission is given from Park, Spring La Fire Rings golfing, swimming not be played so	rom the Parks Department. ake Park and Bluff Park only) , boating and motorìzed
the ir	undersigned, unders estallation of additiona rvice lines.	tand that the park s al tents or stakes an	helter reservati nd causes disru	on fee is non-refundab ption of utility services,	le. If prior appro I agree to be he	val is not obtained for old liable for any repairs
I, the may	undersigned, have re terminate the event at Applicant	eceived the Audio P nd prevent future at	ermit Instruction	ns and understand that n audio permit.	failure to compl	y with the audio instructions
□ APPROV	'ED DENIED					
□ REFER	TO COUNCIL	City Clerk				Date
Receipt #		Book	Online	Park	Police	Staff Initials



1001 Belgrade Ave., PO Box 2055 North Mankato, MN 56003 507-625-4141 Fax: 507-625-4252 www.northmankato.com

For Office Use Only		
APP	ROVED	
D	ENIED	
☐ PARK USE	□ Al	JDIO USE

Application For

PARADE PERMIT

- Application for Parade Permit
- Map of Parade Route
- \$35 Application Fee

Thirty (30) days inadvance of the parade date.

Name of Applicant	Address 200 12th Ave. S.	Phone 515-217-9018	Email WUTTHEY WE
Sponsoring Organization	Minneapous, MN 534	100000	(e)
Name Tional MS Soulty	Address	Phone	"
Contact during event	winga	Phone 402 317	9840 (cel
Spring Lake Shelt		Date May 11 2019 From	n Time To pr
Occasion for Parade Walk	Ms: Mankato		
Parade Description / Composition			
the route stays	in the park of an	es around th	e Lake.
Estimated Number of Participants		XII VOII I -	
As duly authorized representative for a permit to parade in the City ledge, the above is an accurate at the control of the con	of North Mankato, Minnesotand true description of the parace	. I hereby certify that, to the I agree to execute the p	he best of my know- arade according to
this permit and subject to the propagate participants and the order			de for the safety of
Confus Cleve	up	9/12	18
Applicaht ¶	,	Date	
Pursuant to Section 70.21 of the applicant organization. This per of North Mankato and only for	mit shall be valid only under th		
Mr Sulle	-	11/6/	18
Chief of Police		Date	
w 1 1 1 1 1 1 1 1 1 1 1 1 1 1 1 1 1 1 1			
Caswell Sports Director		Date	

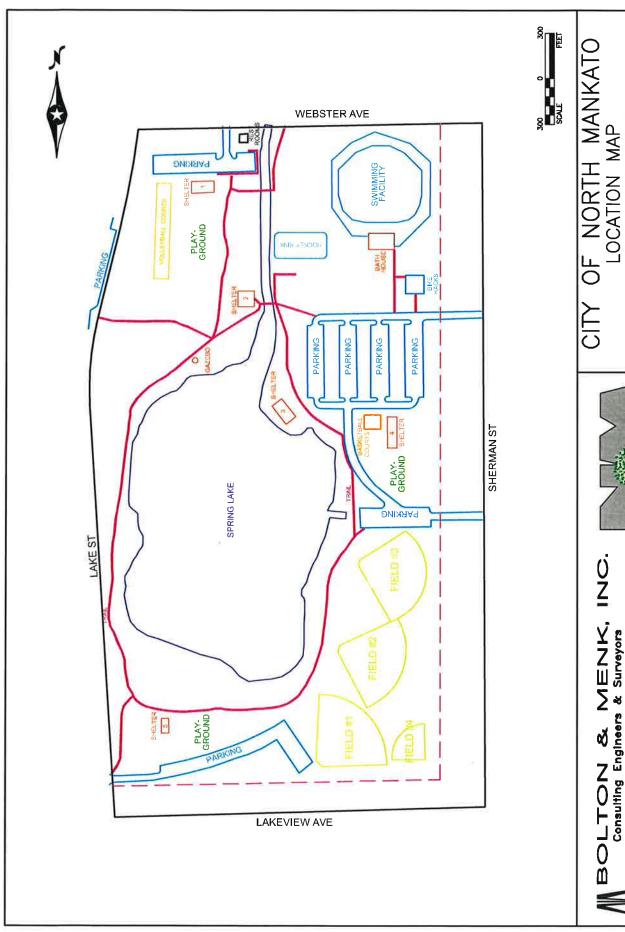


FIGURE NO. OF NORTH MANKATO
LOCATION MAP
SPRING LAKE PARK **APRIL, 2006**

O:\NMAN\Maps\Parks\Spring Lake Park.dwg 1/20/09 9:52 am

MANKATO, MN FAIRMONT, MN SLEEPY EYE, MN WILLMAR, MN BURNSVILLE, MN CHASKA, MN AMES, IA

CITY OF NORTH MANKATO

RESOLUTION APPROVING CONSENT ASSESSMENT AGREEMENT

WHEREAS, the City of North Mankato has, at the property owner's request, paid for certain improvements that will benefit such property, specifically repair/replacement of water line for the following described real estate:

421 Range Street
PIN #18.613.0040
Block 1 "EX W 52" Lot 3 SubdivisionCd 18613 SubdivisionName LAMM'S ADD

Cost: \$5,437.22

WHEREAS, the property owner desires that the cost of the water line be made as a special assessment against the property; and

WHEREAS, the property owner has executed a consent assessment agreement;

NOW, THEREFORE, BE IT RESOLVED BY THE CITY COUNCIL OF THE CITY OF NORTH MANKATO, MINNESOTA, as follows:

That the attached consent assessment agreement is approved and that the City Clerk is directed to forward a certified copy of this resolution along with a copy of the consent assessment agreement to the Nicollet County Auditor.

Adopted by the City Council this 19th day of November 2018.

	Mayor
ATTEST:	
City Clerk	

CONSENT ASSESSMENT AGREEMENT

This Agreement is made between the City of North Mankato (City) and Jesse Pearson (Owner).

The parties are guided in reaching this agreement by the following facts:

1. Owner's property is described as follows:

421 Range Street

PIN #18.613.0040

Block 1 "EX W 52" Lot 3 SubdivisionCd 18613 SubdivisionName LAMM'S ADD

- 2. Owner replaced the water line.
- 3. Owner desires to waive all of the procedures mandated by Chapter 429 of Minnesota Statutes and to consent to the imposition of an assessment directly upon the described property.
- 4. City is willing to pay for the repair in consideration for the owner's consent to the assessment.

The parties therefore make the following agreement:

Adopted this _____ day of _____ , 2018.

1. As a result of the improvement, a special assessment shall be filed against owner's land in the amount of \$5,437.22 The assessment shall be payable in equal installments extending over a period of five (5) years and bear interest at the rate of 7.00% per annum from the date of this agreement. The City may transmit notice of this assessment to the County Auditor.

	City of North Mankato
	By:
	Its: Chy (lark
	$\Delta r \Delta r$
	Property Owner

Property Owner



GSM Plumbing and Drain Cleaning 106 3rd North St **New Ulm MN 56073**

Invoice 3424406 Invoice Date 10/16/2018 **Completed Date**

> **Technicians** Bob Schugel Joe Hunt Josh W

Customer PO Job Address

Jesse Pearson 421 Range Street North Mankato, MN 56003 USA

Balance Due

\$5,437.22

Billing Address Jesse Pearson 421 Range Street North Mankato, MN 56003 USA

Description of Work

Task #	Description	Quantity 1.00	Your Price \$5,203.22	Your Total \$5,203.22
d2015	Aquire permit.	1.00	\$5,205.22	\$5,205.22
	Break concrete inside of home to expose lead water service			
	Break side walk and excavate soil 7' deep to curb shut off.			
	Shut off water to home at curb shut off.			
	Cut line inside of home and in excavated hole outside.			
	Pull in new copper K line while pulling out old lead line.			
	Reconnect curb shut off to new copper line			
	Reconnect meter inside of to new copper line.			
	City inspection			
	Back fill soil			
	Rough in concrete in basement around insulated copper pipe			
	Poor new side walk			
	Spread grass seed (homeowner to Water frequently for seed to grow)			
	Maintain excavation site for level grade 1 yr.			
e67001	Meter	1.00	\$85.00	\$85.00
B20	GSM Plan Membership - 5 Years	1.00	\$149.00	\$149.00
			Member Savi	ings \$776.57
			Sub-Total	\$5,437.22
			Tax	\$0.00
			Total Due	\$5,437.22

Thank you for your business.

This invoice is agreed and acknowledged. Payment is due upon receipt. A service fee will be charged for any returned checks, and a

financing charge of 1% per month shall be applied for overdue amounts.

I have inspected all of the work done by [the contractor] pursuant to the contract terms agreed by me at [LOCATION] [the location described in the contract]. I find that all work has been completed in a satisfactory and workmanlike manner. I have been given the opportunity to address concerns and/or discrepancies in the work provided, and I either have no such concerns or have found no discrepancies or they have been addressed by [the contractor] to my satisfaction. My signature here signifies my full and final acceptance of all work performed by the contractor pursuant to the contract as agreed.

RESOLUTION APPROVING CONSENT ASSESSMENT AGREEMENT

WHEREAS, the City of North Mankato has, at the property owner's request, paid for certain improvements that will benefit such property, specifically repair/replacement of sewer main for the following described real estate:

325 McKinley Ave.

PIN #18.557.1440

Block 25 Lot W 60' of E 145' of N148.5' of Lot 3 Wendel Hodapp's Add

Cost: \$19,328.45

WHEREAS, the property owner desires that the cost of the water line be made as a special assessment against the property; and

WHEREAS, the property owner has executed a consent assessment agreement;

NOW, THEREFORE, BE IT RESOLVED BY THE CITY COUNCIL OF THE CITY OF NORTH MANKATO, MINNESOTA, as follows:

That the attached consent assessment agreement is approved and that the City Clerk is directed to forward a certified copy of this resolution along with a copy of the consent assessment agreement to the Nicollet County Auditor.

Adopted by the City Council this 19th day of November 2018.

	Mayor
ATTEST:	
City Clerk	

CONSENT ASSESSMENT AGREEMENT

This Agreement is made between the City of North Mankato (City) and Max Thomas (Owner).

The parties are guided in reaching this agreement by the following facts:

1. Owner's property is described as follows:

325 McKinley Ave.

PIN #18.557.1440

Block 25 Lot W 60' of E 145' of N148.5' of Lot 3 Wendel Hodapp's Add

- 2. Owner replaced the sewer line.
- 3. Owner desires to waive all of the procedures mandated by Chapter 429 of Minnesota Statutes and to consent to the imposition of an assessment directly upon the described property.
- 4. City is willing to pay for the repair in consideration for the owner's consent to the assessment.

The parties therefore make the following agreement:

1. As a result of the improvement, a special assessment shall be filed against owner's land in the amount of \$19,328.45. The assessment shall be payable in equal installments extending over a period of ten (10) years and bear interest at the rate of 7.00% per annum from the date of this agreement. The City may transmit notice of this assessment to the County Auditor.

Adopted this _____ day of ______, 2018.

City of North Mankato

to C+VI

Property Owner

Property Owner



PO Box 6 • 1058 1st Ave Gibbon, MN 55335 507-834-6413



No. 27822

1326 S Broadway St,
New Ulm, MN 56073
507-354-4212

	Parts Used			INAME MAY Thomas	DATE 10/0/15
				STREET 325 Makinlan Ana	DATE ORDERED
				CITY STATE ZIP	DATE SCHEDULED
			- i -	MONTH Mankato MW MAKE MODEL SERIAL	
				NUMBER	
			- 1	MAKE MODEL SERIAL NUMBER	
				JOB LOCATION	PHONE
			i	ORIGINAL COMPLAINT	WK, PHONE
			i		CELL OR EMAIL
			i		
					□ warranty
				OUR TRAINED PERSONNEL RECOMMEND	CONTRACT SERVICE CONTRACT
				125	□ NORMAL □ RES □ COMM
			ı	<u></u>	
			1	DESCRIPTION OF WORK	PARTS
	•		i	Line Main Sewer	\$ 1
			!	Cat ary wall and make	
				access to install cleanou	/
				Mary Clean of thing	!
			1	-Excavation in Street	
				- replace connection at	i i
			1	city main	1
			i	- line sewer into nouse	į
		-		- open up concrete in	
				pasement + replace	ls i
		-	_i	- hackell loss shall stand	
			1	Tech Name: backfill + Cough in	!
			į	Time: Concrete in pusement	i
				MATERIALS	1
			1	TECHNICIAN CERT.# 107AL PARTS AND CHARGES MATERIALS	\ \ \ \ \ \ \ \ \ \ \ \ \ \ \ \ \ \ \
				TERMS: DUE UPON COMPLETION SUB-	10 200 1/2
			i	I HAVE THE AUTHORITY TO ORDER THE ABOVE WORK AND DO SO ORDER AS OUTLINED ABOVE. IT IS AGREED THAT THE SELLER WILL	14, 200, 75
			1	RETAIN TITLE TO ANY EQUIPMENT OR MATERIAL FURNISHED UNTIL FINAL AND COMPLETE PAYMENT IS MADE, AND IF SETTLEMENT IS NOT MADE AS AGREED, THE SELLER SHALL HAVE THE RIGHT TO REMOVE	i
Additional Parts Listing On Each of PLY 5	TOTAL PARTS	\$	1	SAME AND THE SELLER WILL BE HELD HARMLESS FOR ANY DAMAGES RESULTING FROM THE REMOVAL THEREFOR. CHARGE	1
ABOR GUARANTEE	s per manufacturer specifications			TOTAL AMOUNT	12221 LK
o not, of course, guarantee other orts, they will be charged senara	e relative to the equipment serviced as notice parts than those we supply. If repairs labor b ely.	ecome necessary due l	o other defective	AUTHORIZED SIGNATURE OUE ABOVE ORDERED WORK HAS BEEN COMPLETED AND I ACKNOWLEDGE RECEIPT OF MY COPY.	9,325 170 DATE
MPOSED FOR DISASSEMBLY, F	AUTHORIZED OUT OF COMPLETION IS N REASONABLY OR PARTIALLY COMPLETED	OT AUTHORIZED, A CH WORK	HARGE WILL BE		//

N1928

RESOLUTION DECLARING COSTS TO BE ASSESSED FOR MUNICIPAL CHARGES

WHEREAS, pursuant to Section 50.04 (H) of the North Mankato City Code providing that delinquent utility charges constitute a lien upon the premises served; and

WHEREAS, the City of North Mankato has incurred municipal charges for services rendered in accordance with the following information; and

WHEREAS, all such costs are to be assessed against the property affected thereby;

NOW, THEREFORE, BE IT RESOLVED BY THE CITY COUNCIL OF THE CITY OF NORTH MANKATO, MINNESOTA, that the following costs shall be assessed against such property in the amount and terms as specified on Exhibit A of this resolution.

Adopted by the City Council this 19th day of November 2018.

	Mayor	
ATTEST:		
City Clerk		

T
Designation of the Company of the State of t
1815 0100
225.68
731 LYNDALE ST NORTH MANKATO NN 56003
PLANO TX 75024 MONTICELLO AN 56362
SOD GRANITE PKY P., ZZZ E RNER ST M
190 CHICKLAMBING 273
FEDERAL NATIONAL MORTGAGE ASSOCIATION ETC
05-00-710-005 A FE

October 26, 2018

«LandlordOwner» «LO_Attention_Line» «LandlordOwner_Mailing_Address» «LO_city_Mailing_Address_»

«Account_No» «Service_Address» «Parcel Number»

«LandlordOwner»

The City of North Mankato Ordinance No. 50.04 (H) provides that utility charges constitute a lien upon the premises served. If you are the owner and rent out the property, you are ultimately responsible for any unpaid utility charges. Accounts which are delinquent may be certified to the County Auditor for collection with property taxes due this coming year.

The service address above has a delinquent balance of \$aCollection Amount, as of September 12, 2018 which will be certified to the County Auditor at the City Council's November 19th meeting. In addition, a seven percent (7%) annual rate of interest will be applied to the delinquent balance. If you wish to avoid interest charges, payment of the delinquent balance must be received or postmarked with the payment stub (below) by November 26, 2018, to:

City of North Mankato
Attn: Utility Billing
1001 Belgrade Avenue
P.O. Box 2055
North Mankato, MN 56002-2055

If you recently sent a payment or if you have a question regarding this notice, please call our utility billing customer service representative at (507) 625-4141. Thank you for your cooperation in this matter.

Sincerely,

Kevin McCann Finance Director

Cc: «Name»

Please return this payment stub with your check. Thank you.

Account Number: «Account_No»
Service Address: «Service_Address»
Property ID: «Parcel_Number»

Delinquent balance: \$«Collection_Amount»

(Please pay by November 26, 2018)

October 26, 2018

«Name» «Attention_Line» «Street_Mailing_Address» «City_Mailing_Address»

Account Number: «Account_No»
Service Address: «Service_Address»
Property ID: «Parcel_Number»

The City of North Mankato Ordinance No. 50.04 (H) provides that utility charges constitute a lien upon the premises served. If you are the owner and rent out the property, you are ultimately responsible for any unpaid utility charges. Accounts which are delinquent may be certified to the County Auditor for collection with property taxes due this coming year.

The service address above has a delinquent balance of \$«Collection Amount», as of September 12, 2018, which will be certified to the County Auditor at the City Council's November 19th meeting. In addition, a seven percent (7%) annual rate of interest will be applied to the delinquent balance. If you wish to avoid interest charges, payment of the delinquent balance must be received or postmarked with the payment stub (below) by November 26, 2018, to:

City of North Mankato
Attn: Utility Billing
1001 Belgrade Avenue
P.O. Box 2055
North Mankato, MN 56002-2055

If you recently sent a payment or if you have a question regarding this notice, please call our utility billing customer service representative at (507) 625-4141. Thank you for your cooperation in this matter.

Sincerely,

Kevin McCann Finance Director

Cc: «LandlordOwner»

Please return this payment stub with your check. Thank you.

Account Number: «Account_No»
Service Address: «Service_Address»

Property ID: «Account_No»

Delinquent balance: \$«Collection Amount»

(Please pay by November 26, 2018)

CITY OF NORTH MANKATO REQUEST FOR COUNCIL ACTION



Agenda Item 10A	epartment: Administration	Council Meeting Date: 11/19/18
TITLE OF ISSUE: Consider Resolution	Ordering Improvement a	nd Preparation of Plans Project No. 18-05 DEF
Commerce Drive Improvement.	- 1 doi g p . 0 , d d u	and a topulation of a main a toject 1.01 to be 222
BACKGROUND AND SUPPLEMENTA	L INFORMATION: A P	ublic Hearing was held earlier in the evening
		improvement. Council may now decide to
order the improvement and prepare the p	olans.	
DECLIESTED COUNCIL ACTION, Ado	nt Decolution Ordering I	If additional space is required, attach a separate sheet
No. 18-05 DEF Commerce Drive Improve		mprovement and Preparation of Plans Project
No. 10-03 DEF Commerce Drive Improve	anent.	
For Clerk's Use:	SUPPO	DRTING DOCUMENTS ATTACHED
	50110	MING DOCUMENTS ATTACHED
Motion By:	Resolution Or	dinance Contract Minutes Map
Second By:		
Vote Decoud. Ass. No.		
Vote Record: Aye Nay Steiner	Other (specif	30)
Norland	Other (speen	y)
Freyberg	7	
Whitlock	**	
Dehen	9	
Workshop		Refer to:
X Regular Meeting		Table until:
Special Meeting		Other:
	II .	

RESOLUTION NO.

RESOLUTION ORDERING IMPROVEMENT AND PREPARATION OF PLANS PROJECT NO. 18-05 DEF COMMERCE DRIVE IMPROVEMENT

WHEREAS, a resolution of the city council adopted the 5th day of November 2018, fixed a date for a council hearing on Improvement No. 18-05 DEF, the proposed improvement of Commerce Drive from Lookout Drive to Lor Ray Drive; and

WHEREAS, notice of the hearing was published twice, a week apart, with the last publication being at least three days before the hearing date, and ten days' mailed notice was given, and

WHEREAS, the hearing was held thereon on the 19th day of November, 2018, at which all persons desiring to be heard were given an opportunity to be heard thereon.

NOW, THEREFORE, BE IT RESOLVED BY THE CITY COUNCIL OF THE CITY OF NORTH MANKATO, MINNESOTA, as follows:

- 1. Such improvement is necessary, cost-effective, and feasible as detailed in the feasibility report.
- 2. Such improvement is hereby ordered as proposed in the council resolution adopted the 5th day of November, 2018.
- 3. Such improvement has no relationship to the Comprehensive Plan.
- 4. Bolton & Menk is hereby designated as the engineer for this improvement. The engineer shall prepare plans and specifications for the making of such improvement.
- 5. The City Council declares its official intent to reimburse itself for the costs of the improvement from the proceeds of tax exempt bonds.

Adopted by the City Council this 19th day of November 2018.

ATTEST:	Mayor	
City Clerk		

Abstract of Votes Cast In the Precincts of the City of North Mankato State of Minnesota at the State General Election Held Tuesday, November 6, 2018

as compiled from the official returns.

Abstract print version 23157, generated 11/9/2018 9:44:39 AM

Summary of Totals City of North Mankato Tuesday, November 6, 2018 State General Election

Number of persons registered as of 7 a.m.	8434
Number of persons registered on Election Day	909
Number of accepted regular, military, and overseas absentee ballots and mail ballots	962
Number of federal office only absentee ballots	4
Number of presidential absentee ballots	0
Total number of persons voting	6955

Summary of Totals City of North Mankato Tuesday, November 6, 2018 State General Election

KEY TO PARTY ABBREVIATIONS

NP - Nonpartisan

Mayor (North Mankato)

		NP Stefanie Jaquette 1935
		NP Craig R. Amundson 967
WI WRITE-IN** 15		NP Sandra Oachs 2069 WI WRITE-IN**
NP Lucy Lowry 2760	(Elect 2)	NP Kenny DeWitte 905 NP Matt Peterson 1635
NP Mark Dehen 3837	Council Member at Large (North Mankato) (Elect 2)	NP Diane Norland 2113 NP Chris Shearman 1200

Detail of Election Results

	Total Number of Persons Voting	2	988	952	952	1194	1307	1259	301	6955
lection	Persons Registered on Election Day	0	91	74	86	95	113	104	43	909
City of North Mankato Tuesday, November 6, 2018 State General Election	Persons Registered as of 7 A.M.	м	1200	1163	1194	1383	1572	1520	399	8434
	Precinct	07 0213 : NORTH MANKATO	52 0070 : NORTH MANKATO P-1	52 0075 : NORTH MANKATO P-2	52 0080 : NORTH MANKATO P-3	52 0085 : NORTH MANKATO P-4	52 0090 : NORTH MANKATO P-5	52 0095 : NORTH MANKATO P-6	52 0100 : NORTH MANKATO P-7	City of North Mankato Total:

Detail of Election Results City of North Mankato Tuesday, November 6, 2018 State General Election

Office Title: Mayor (North Mankato)

Precinct		N .	M
Ma	Mark Denen	Lucy Lowry	WRITE-IN**
07 0213 NORTH MANKATO	-	0	0
52 0070 : NORTH MANKATO P-1	479	459	S
52 0075 NORTH MANKATO P-2	457	442	S
52 0080 NORTH MANKATO P-3	506	374	-
52 0085 NORTH MANKATO P-4	929	466	-
52 0090 NORTH MANKATO P-5	781	486	-
52 0095 : NORTH MANKATO P-6	747	457	-
52 0100 NORTH MANKATO P-7	190	92	-
Total:	3837	2760	15

Office Title: Council Member at Large (North Mankato) (Elect 2)

Precinct	NP Diane Norland	NP Kenny DeWitte	NP Sandra Oachs Craig R. Am	NP Craig R. Amundson	NP Stefanie Jaquette
07 0213 : NORTH MANKATO	0	-	0	-	0
52 0070 NORTH MANKATO P-1	291	133	300	156	317
52 0075 NORTH MANKATO P-2	329	106	272		314
52 0080 NORTH MANKATO P-3	285	138	222	135	295
52 0085 NORTH MANKATO P-4	401	151	375		352
52 0090 NORTH MANKATO P-5	418	170	428		317
52 0095 NORTH MANKATO P-6	325	178	406		289
52 0100 NORTH MANKATO P-7	49	28	99	30	51
Total:	2113	902	2069	296	1935

Detail of Election Results City of North Mankato Tuesday, November 6, 2018 State General Election

Office Title: Council Member at Large (North Mankato) (Elect 2)

Precinct	NP Chris Shearman	NP Matt Peterson	WRITE-IN**
07 0213 NORTH MANKATO	0	0	0
52 0070 : NORTH MANKATO P-1	122	202	10
52 0075 NORTH MANKATO P-2	158	179	7
52 0080 : NORTH MANKATO P-3	142	236	2
52 0085 : NORTH MANKATO P-4	194	263	9
52 0090 ; NORTH MANKATO P-5	253	353	6
52 0095 NORTH MANKATO P-6	244	324	6
52 0100 : NORTH MANKATO P-7	87	78	-
Total:	1200	1635	4

pages to be a I, and correct copy of the original abstract and return of the votes cast in the City of North Mankato State General Election held on Tuesday, November 6, 2018. State of Minnesota City of North Mankato

, 2018.

Witness my hand and official seal of office this day of

CITY OF NORTH MANKATO RESULTS OF 2018 GENERAL ELECTION

	1	2	က	4	5	9	7	TOTAL
Number	1200	1163	1194	1383	1572	1520	399	8431
registered								
at 7 a.m.								
Number	91	74	86	95	113	104	43	909
Registered								
at Polls								
Total	1291	1237	1280	1478	1685	1624	442	9037
Number								
Registered								
Total	875	842	783	1004	1110	1103	271	5988
umber								
Voting in								
Polis								
Total	113	110	169	190	197	156	30	965
number of								
voters								
voting								
sentee.								
Total	886	952	952	1194	1307	1259	301	6955
number of								
Voters								
% Turnout	77%	77%	74%	81%	78%	78%	%89	77%
of								
Registered								
Voters								